Indus Valley - Geography Knowledge Organiser

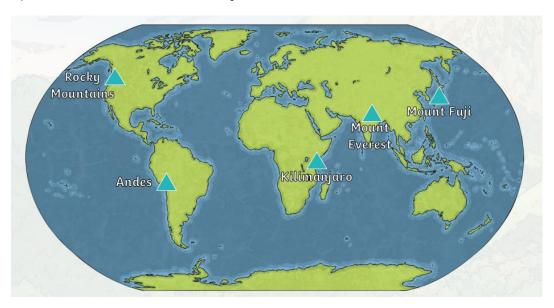
Mountains

A mountain is a large, rocky raised part of the Earth's surface that is much higher than a hill. A mountain's highest point is called its peak or summit. Mountains are 600m in height or taller. They are usually found in groups called mountain ranges.

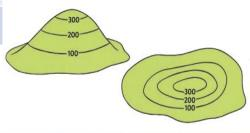
Mountains around the world

| Name | Range | Cantinent | Height |
|----------------------|-----------------------|------------------|--------|
| Mount Everest | Himalayas | Asia | 8848m |
| K2 | Karakoram | Asia | 861lm |
| Aconcagua | Andes | South America | 6962m |
| Mount Kilimanjaro | Eastern Rift | Africa | 5895m |
| Mount Kenya | Eastern Rift | Africa | 5199m |
| Mount Ararat | Armenian Highlands | Europe | 5137m |
| Mount Olympus | Olympus | Europe | 2917m |
| Mount Kosciuszko | Snowy Mountains | Australia | 22828m |
| Ben Nevis | Grampian Mountains | Europe | 1345m |

To locate mountains on a topographical map we can use a legend which tells us areas of high ground.



To accurately locate mountains we can use longitude and latitude lines. These lines form our coordinates. This is a number that specifically identifies a place.



We can measure the size of mountains through contour lines. They are usually marked in 5m or 10m intervals. The closer the lines are together, the steeper the slope will be.

Mountain formation

Mountains form over millions of years. They are made when the Earth's tectonic plates push together or move apart. Mountains are also formed when magma underneath the Earth's crust pushes large areas of land upwards. There are six types of mountains.

Fold mountains



summit

face

snow line

ridge

Fault-block mountains



Mountain features

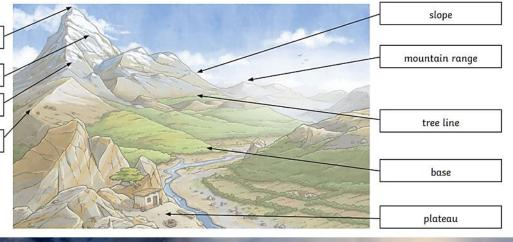


Glossary

| Tectonic plate | Pieces of the earth's crust connected together. |
|----------------|---|
| Climate | The usual weather patters of a place. |
| Foothill | A low hill at the base of a mountain or range. |
| Outcrop | A rock formation that is visible on the surface. |
| Plateau | An area of fairly level high ground. |
| <u> </u> | TI 1:1 1 : 1 0 |

The highest point of a hill or mountain. Summit

A low area of land Valley between hills or mountains.



Dome mountain

People visit mountains for:

- The view
- Keeping fitThe challenge
- Skiing
- Climbing
- · Photography